### **Planning Committee**

Wednesday 19<sup>th</sup> of August 2020 10:00am






#### DC19/260

Erection of 2 six storey flatted blocks, comprising of 48 flats, Dumbarton Road, Old Kilpatrick



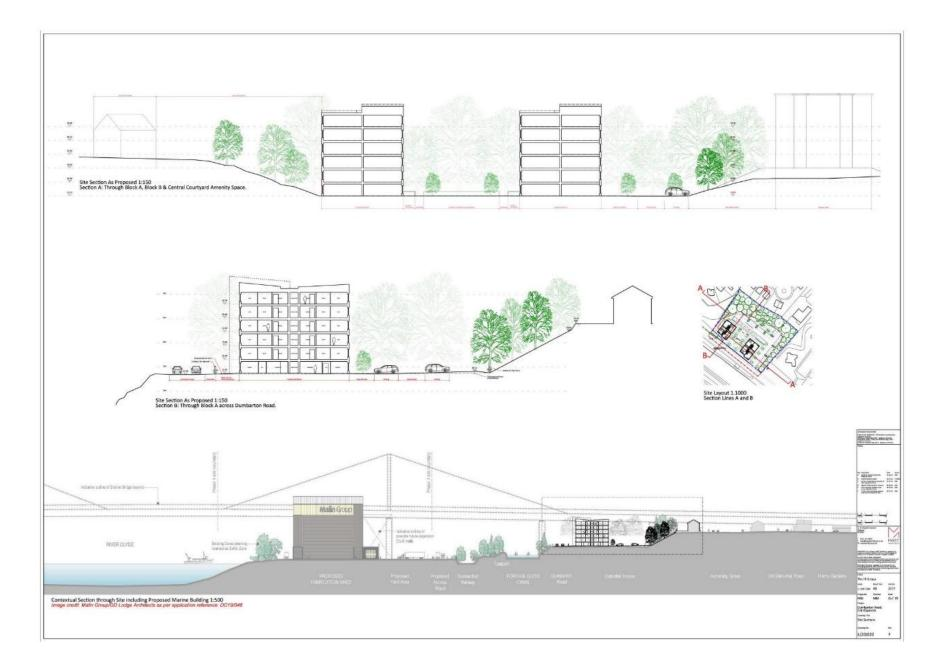












#### Proposed Street View



View along Dumbarton Road, facing East

Dumbarton Road - Design and Access Statement



#### Proposed Street View



View along Dumbarton Road, facing South-East

Dumbarton Road - Design and Access Statement



#### DC17/204

Erection of four new dwelling houses at Land Adjacent to Three Acres, Cochno Road Hardgate





#### DC19/231

Erection of residential development comprising 44 dwellings and 22 flats with associated infrastructure, parking and landscaping at Housing Development Site surrounding Muir Road, Dumbarton



















PLANNING

Caledonian Housing Association

ECD Architects

Debot conditions leave

Central Birling, 20 Canno Street

Geograph of 300.

\*\*Trace and

Mur Roed Housing Development Renton G82

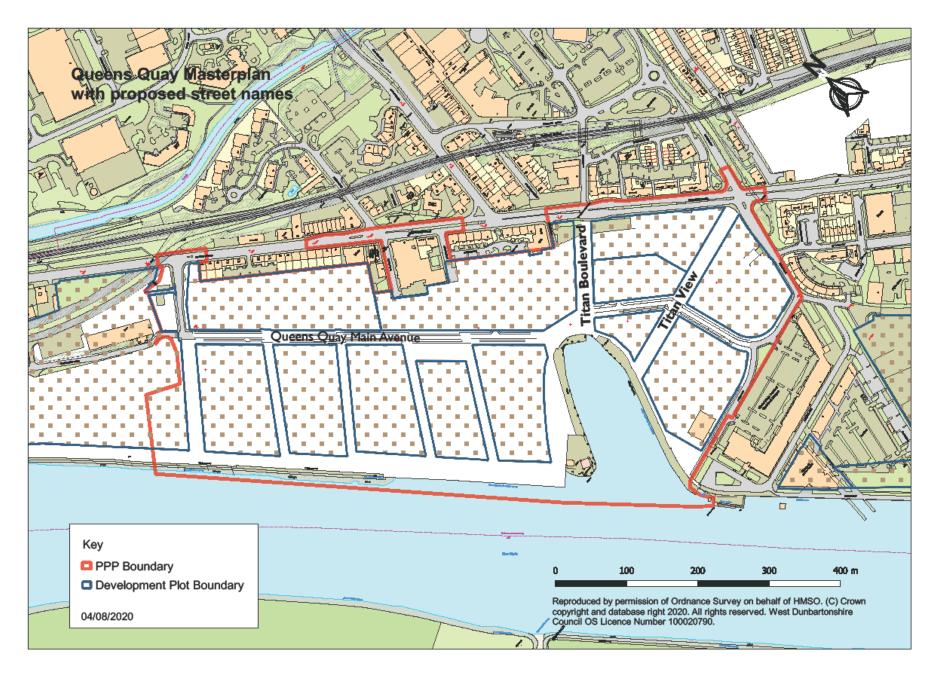
Street View

66A3 14/11/19 P-18 AG0026\_750 CW

## Street Naming for Development at Queens Quay, Clydebank







## Street Naming and Numbering application at Carrochan Road, Balloch













17-09 AL(0)04

# Street Naming and Numbering application at former Highdykes Primary School, Braehead Bonhill





